



(07) 3085 7469

scientists and engineers

JBP

477 Boundary Street Spring Hill QLD 4004

Legend

Mapping Extent

Road Centrelines

Present Day Inundation Extents





2% AEP Storm Tide Level

1% AEP Storm Tide Level

HHWSS - High High Water Solstices Springs (highest water level from spring tides) AEP - Annual Exceedance Probability SSP - Shared Socioeconomic Pathway (climate change scenario)

PROJECT ID	2021s1471
AUTHOR	CS
LAST MODIFIED	29/08/2022
VERSION	1

JBPACIFIC does not warrant the accuracy or completeness of the information displayed in this map. Any person using it does so at their own risk. JBPACIFIC shall bear no responsibility or liability for any errors, faults, defects, or omissions in the information.

Filename: N:\2021\Projects\2021s1471 - Hydrosphere - CVC CMP Stage 2-4\1_WIP\HM\Graphical\GIS\Projects\CLA Model Results_CS.qgz

Title

Clarence River Inundation Extents -Present Day

Project

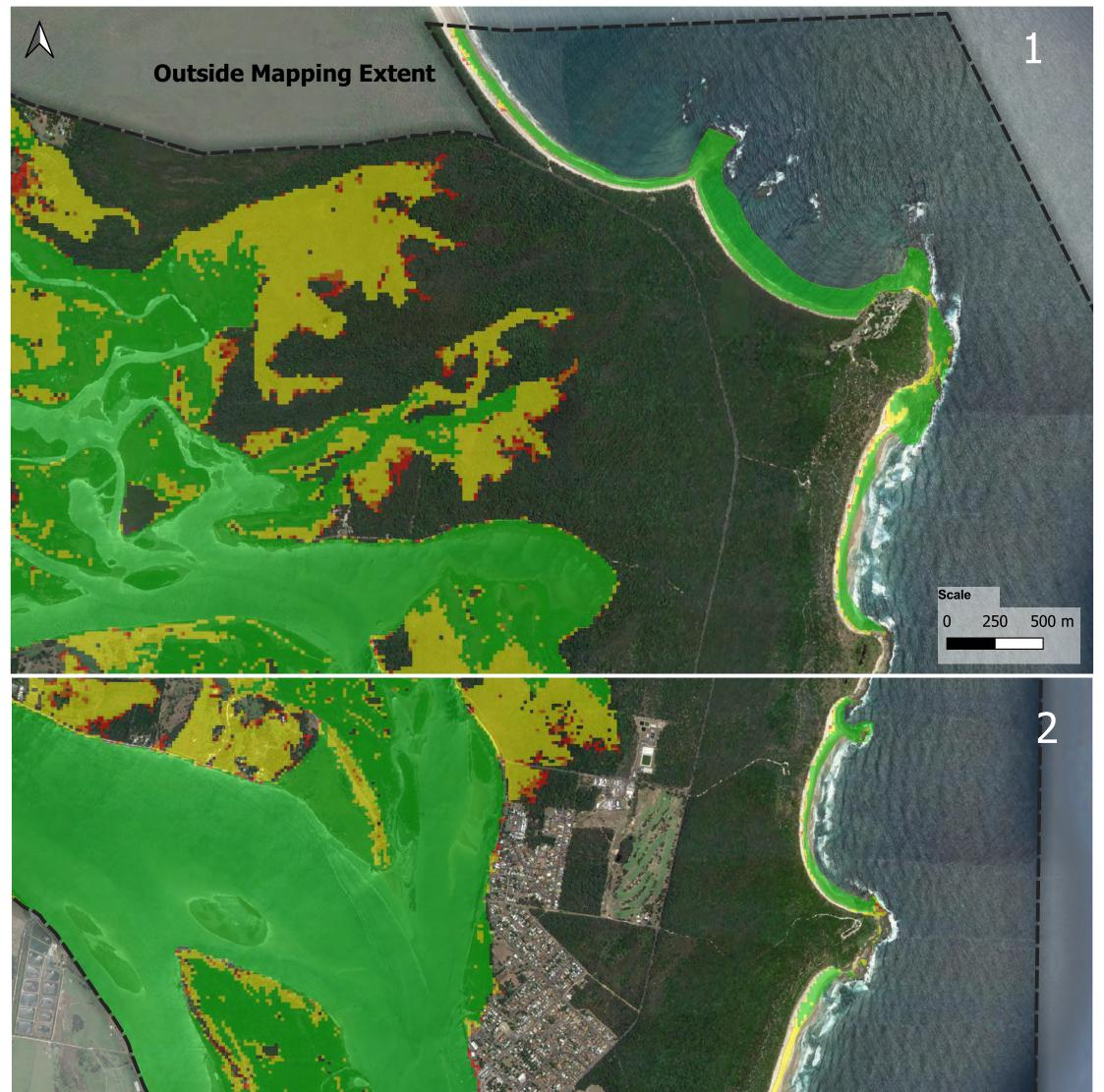
2021s1471 - Hydrosphere -CVC CMP Stage 2 - 4

Client

Hydrosphere Consulting

Data Sources: Roads © 2019 NSW Government DCDB (c) 2017 NSW Government Imagery (c) 2021 NSW 7Maps

Date 29/08/2022





(07) 3085 7469

scientists and engineers

JBP

477 Boundary Street Spring Hill QLD 4004

Legend

Mapping Extent

------ Road Centrelines

2043 SSP2 Inundation Extents





2% AEP Storm Tide Level



HHWSS - High High Water Solstices Springs (highest water level from spring tides) AEP - Annual Exceedance Probability SSP - Shared Socioeconomic Pathway (climate change scenario)

PROJECT ID	2021s1471
AUTHOR	CS
LAST MODIFIED	29/08/2022
VERSION	1

JBPACIFIC does not warrant the accuracy or completeness of the information displayed in this map. Any person using it does so at their own risk. JBPACIFIC shall bear no responsibility or liability for any errors, faults, defects, or omissions in the information.

Filename: N:\2021\Projects\2021s1471 - Hydrosphere - CVC CMP Stage 2-4\1_WIP\HM\Graphical\GIS\Projects\CLA Model Results_CS.qgz

Title

Clarence River Inundation Extents - 2043 SSP2

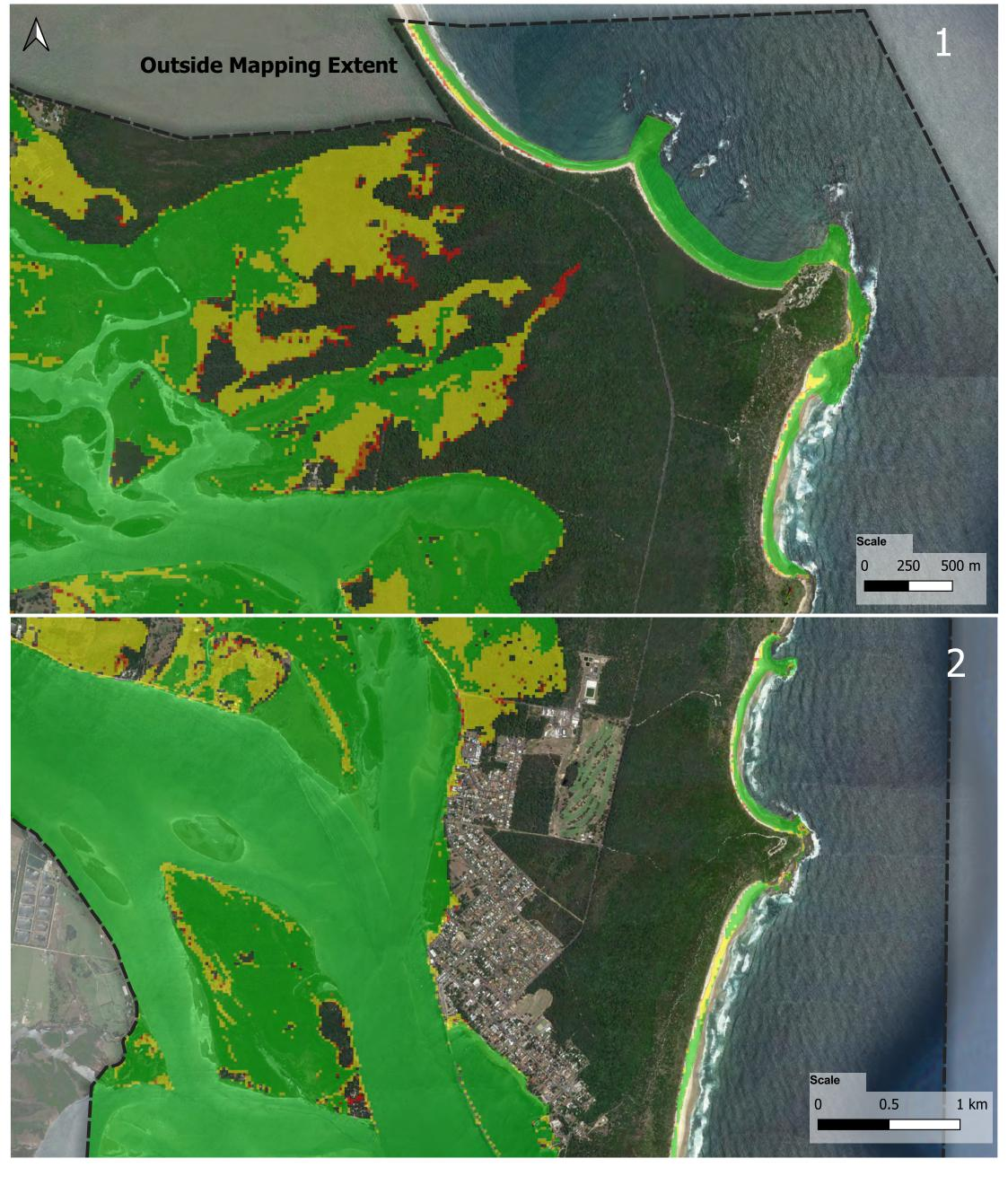
Project

2021s1471 - Hydrosphere -CVC CMP Stage 2 - 4

Client

Hydrosphere Consulting

Data Sources: Roads © 2019 NSW Government DCDB (c) 2017 NSW Government Imagery (c) 2021 NSW 7Maps



(07) 3085 7469

scientists and engineers

JBP

477 Boundary Street Spring Hill QLD 4004

Legend

Mapping Extent

------ Road Centrelines

2073 SSP2 Inundation Extents





2% AEP Storm Tide Level



HHWSS - High High Water Solstices Springs (highest water level from spring tides) AEP - Annual Exceedance Probability SSP - Shared Socioeconomic Pathway (climate change scenario)

PROJECT ID	2021s1471	
AUTHOR	CS	
LAST MODIFIED	29/08/2022	
VERSION	1	

JBPACIFIC does not warrant the accuracy or completeness of the information displayed in this map. Any person using it does so at their own risk. JBPACIFIC shall bear no responsibility or liability for any errors, faults, defects, or omissions in the information.

Filename: N:\2021\Projects\2021s1471 - Hydrosphere - CVC CMP Stage 2-4\1_WIP\HM\Graphical\GIS\Projects\CLA Model Results_CS.qgz

Title

Clarence River Inundation Extents - 2073 SSP2

Project

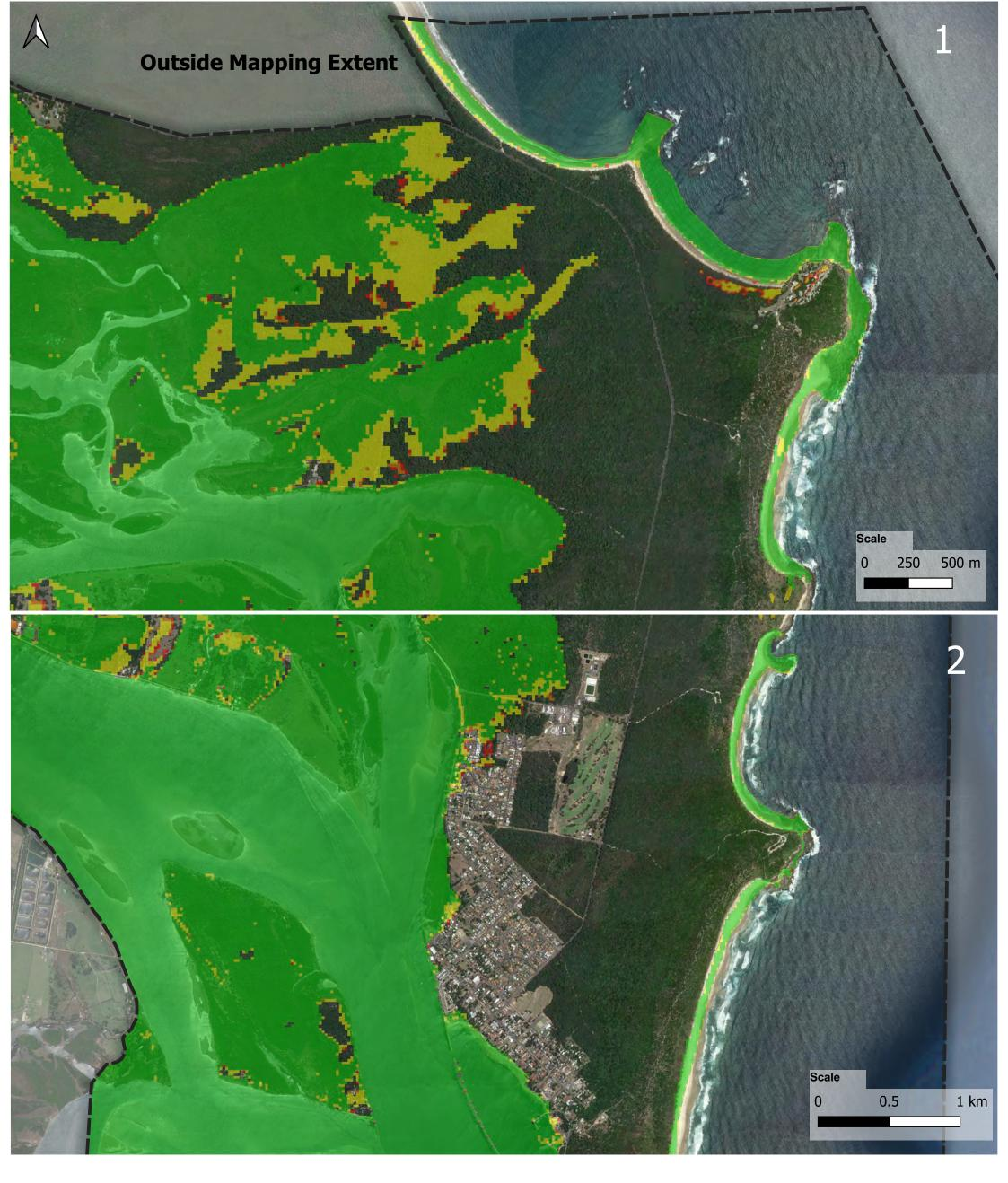
2021s1471 - Hydrosphere -CVC CMP Stage 2 - 4

Client

Hydrosphere Consulting

Data Sources: Roads © 2019 NSW Government DCDB (c) 2017 NSW Government Imagery (c) 2021 NSW 7Maps

Date 29/08/2022



(07) 3085 7469

scientists and engineers

JBP

477 Boundary Street Spring Hill QLD 4004

Legend

Mapping Extent

----- Road Centrelines

2123 SSP2 Inundation Extents



10% AEP Storm Tide Level

2% AEP Storm Tide Level

1% AEP Storm Tide Level

HHWSS - High High Water Solstices Springs (highest water level from spring tides) AEP - Annual Exceedance Probability SSP - Shared Socioeconomic Pathway (climate change scenario)

PROJECT ID	2021s1471
AUTHOR	CS
LAST MODIFIED	29/08/2022
VERSION	1

JBPACIFIC does not warrant the accuracy or completeness of the information displayed in this map. Any person using it does so at their own risk. JBPACIFIC shall bear no responsibility or liability for any errors, faults, defects, or omissions in the information.

Filename: N:\2021\Projects\2021s1471 - Hydrosphere - CVC CMP Stage 2-4\1_WIP\HM\Graphical\GIS\Projects\CLA Model Results_CS.qgz

Title

Clarence River Inundation Extents - 2123 SSP2

Project

2021s1471 - Hydrosphere -CVC CMP Stage 2 - 4

Client

Hydrosphere Consulting

Data Sources: Roads © 2019 NSW Government DCDB (c) 2017 NSW Government Imagery (c) 2021 NSW 7Maps

Date 29/08/2022